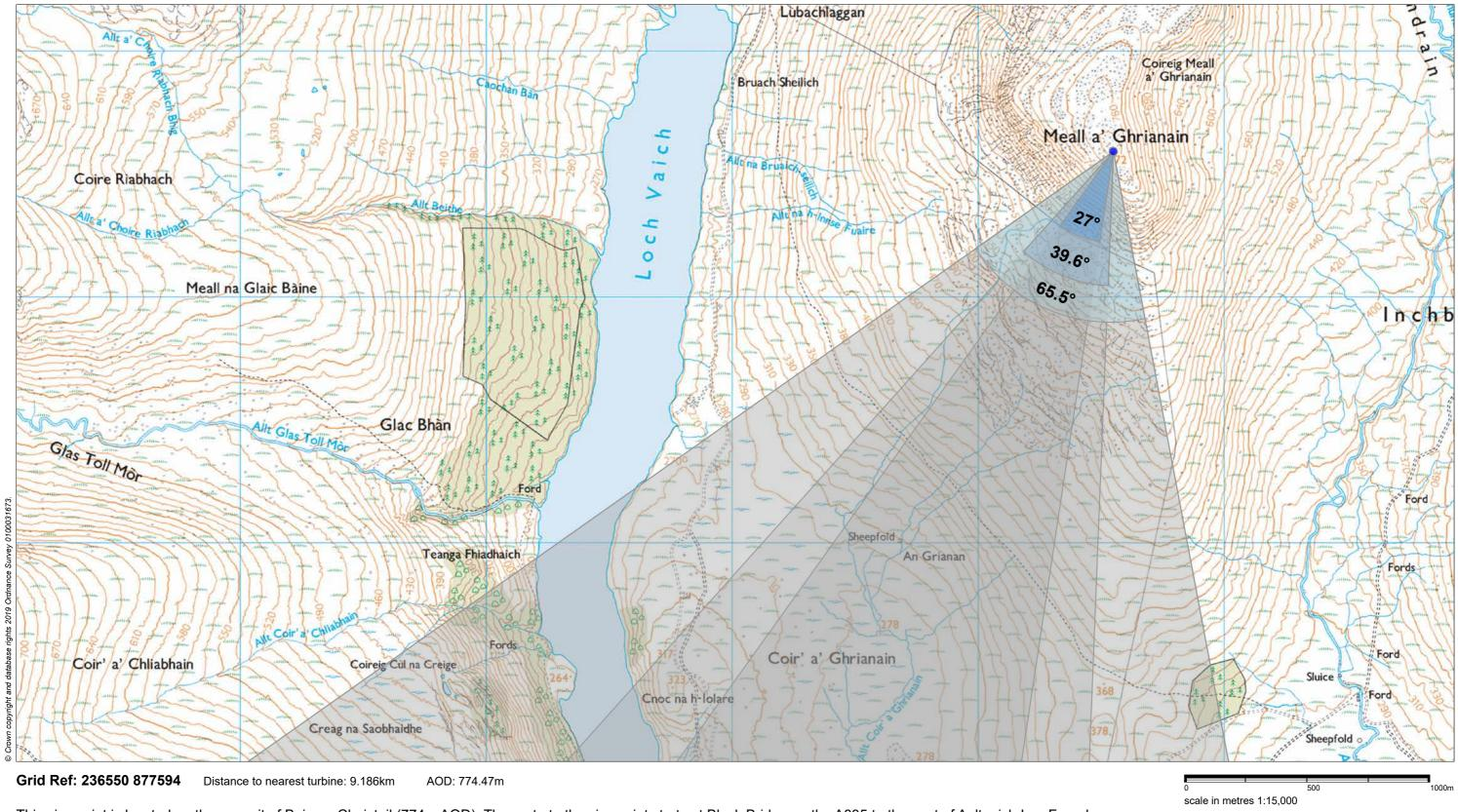
Viewpoint 8: Beinn a Chaisteil



This viewpoint is located on the summit of Beinn a Chaisteil (774m AOD). The route to the viewpoint starts at Black Bridge on the A835 to the east of Aultguish Inn. From here a track is routed north-west through Strath Vaich and then northwards along the eastern shore of Loch Vaich. At the northern end of the loch, walkers must navigate a route, eastwards, across the steep hill slopes to reach the summit.

THC Viewpoint 8 **Beinn a Chaisteil**Fig 9.40

Amended Lochluichart Wind Farm Extension II SI

Extent of 50mm single frame image



Viewpoint 8: Beinn a Chaisteil

Distance to nearest turbine: 9.186km


Camera: EOS 6D


Focal length: 50mm vertical (27°) x 28mm horizontal (65.5°)

Camera height: 1.5m

Date: 04/05/17

7 Time: 09:17





Lochluichart Ext

Fairburn (24.88km)

Lochluichart (11.14km)

(irkan (9.17km)

Corriemoillie (9.57km)

Lochluichart Extn (10.12km)

Amended Lochluichart Extn 2 (9.186km)



Viewpoint 8: Beinn a Chaisteil



Viewpoint 8: Beinn a Chaisteil