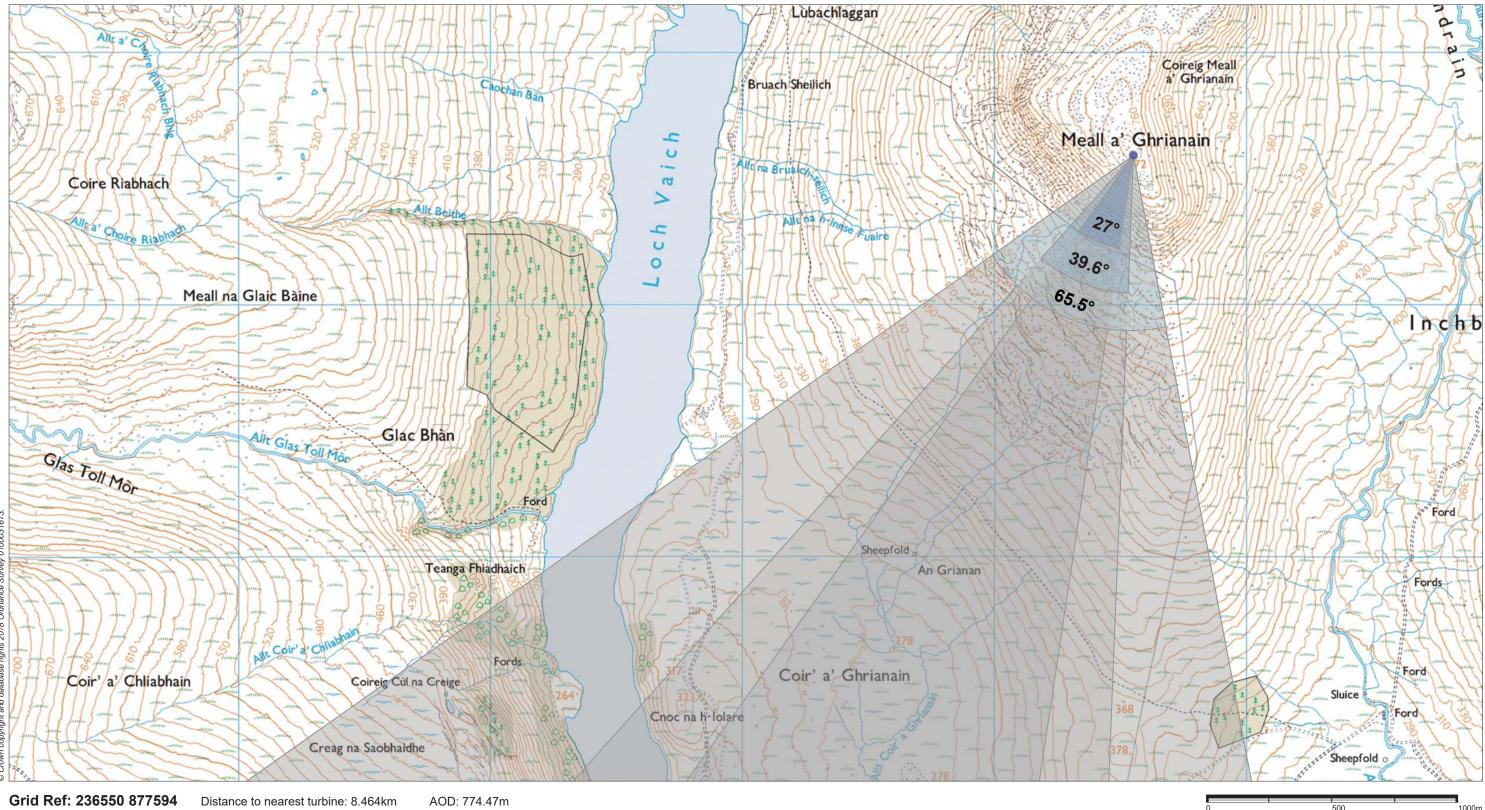
Viewpoint 8: Beinn a Chaisteil



This viewpoint is located on the summit of Beinn a Chaisteil (774m AOD). The route to the viewpoint starts at Black Bridge on the A835 to the east of Aultguish Inn. From here a track is routed north-west through Strath Vaich and then northwards along the eastern shore of Loch Vaich. At the northern end of the loch, walkers must navigate a route, eastwards, across the steep hill slopes to reach the summit.

scale in metres 1:15,000

THC Viewpoint 8 Beinn a Chaisteil Fig 9.40

Lochluichart Wind Farm **Extension II EIA**

- Extent of 50mm single frame image —



Viewpoint 8: Beinn a Chaisteil

Distance to nearest turbine: 8.464km Camera: EOS 6D

Focal length: 50mm vertical (27º) x 28mm horizontal (65.5º)

The images contained on this page and the following two pages are not representative of scale and distance from the actual Viewpoint and show the wind farm development in its wider landscape context only.

IMAGES FOR LANDSCAPE ASSESSMENT

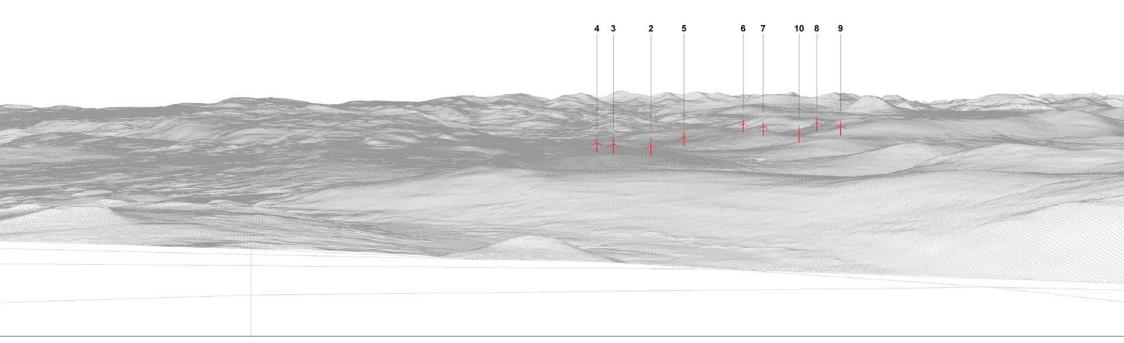
Camera height: 1.5m


Date: 04/05/17

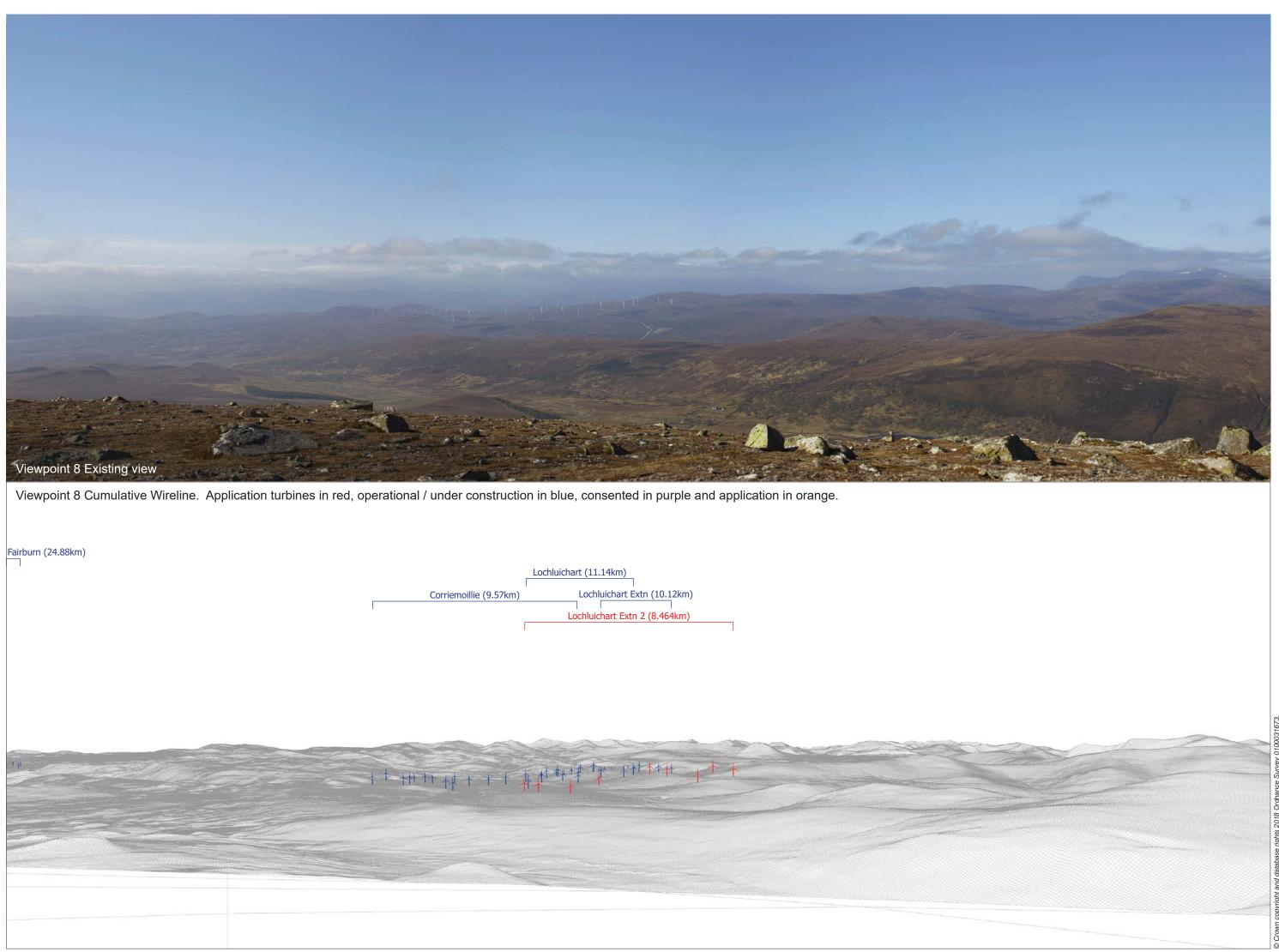
Time: 09:17




Viewpoint 8 Wireline overlay











Viewpoint 8: Beinn a Chaisteil

Distance to nearest turbine: 8.464km Camera: EOS 6D Focal length: 50mm

When viewed at a comfortable arm's length, this image is representative of the maximum field of view of clear vision but is not representative of scale and distance.

IMAGES FOR VISUAL IMPACT ASSESSMENT

Camera height: 1.5m

Date: 04/05/17



Viewpoint 8: Beinn a Chaisteil

IMAGES FOR VISUAL IMPACT ASSESSMENT

Camera height: 1.5m

Date: 04/05/17

Time: 09:17