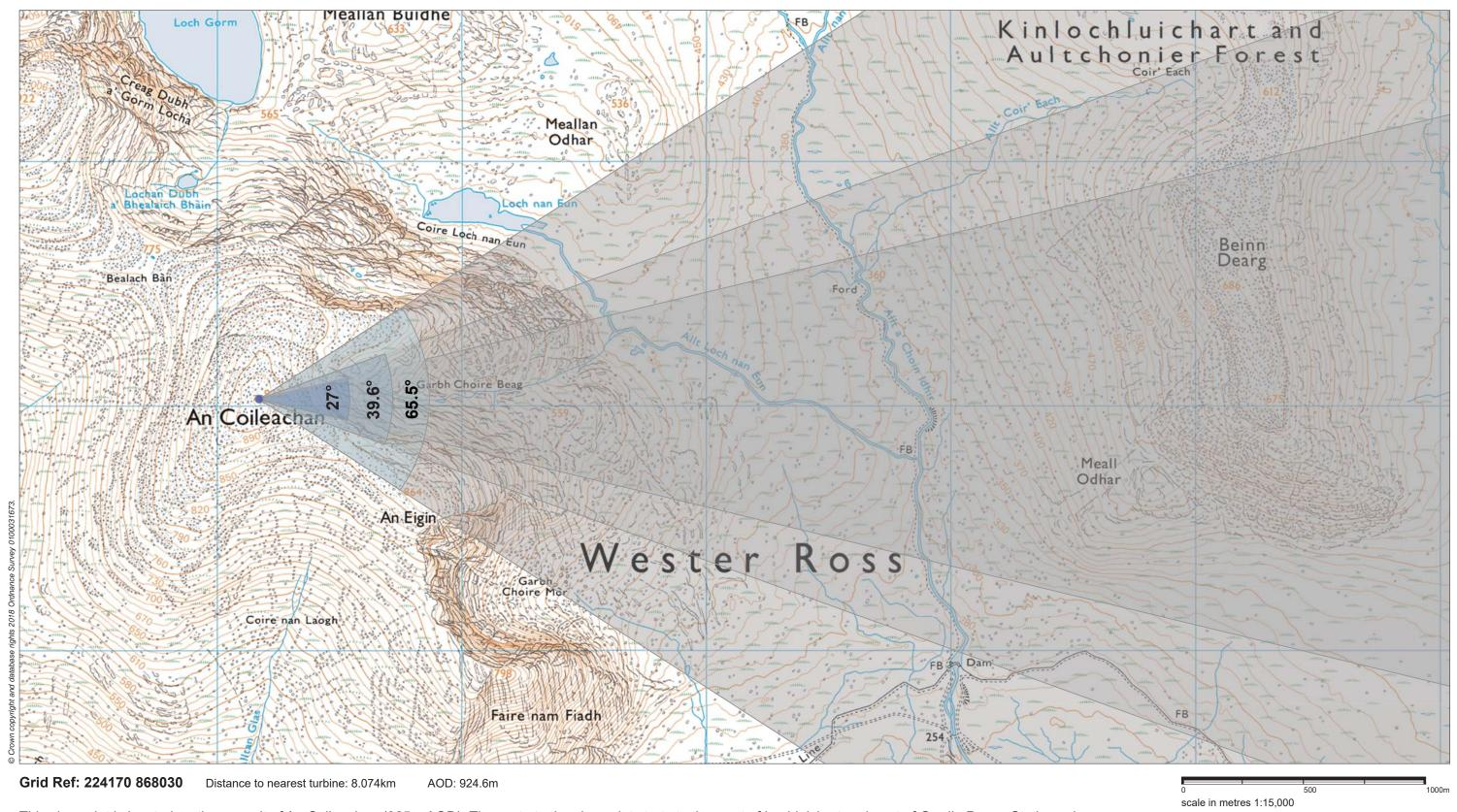
## **Viewpoint 6: An Coileachan**



This viewpoint is located on the summit of An Coileachan (925m AOD). The route to the viewpoint starts to the west of Lochluichart and east of Grudie Power Station, where an access track provides a turn-off to the north from the A832. The track follows the course of the Grudie River to the north-west and then the northern shore of Loch Fannich to the west. From Fannich Lodge, walkers must navigate a route north-east across the steep hill slopes to reach the summit.

THC Viewpoint 6 **Summit of An Coileachan**Fig 9.38

Lochluichart Wind Farm Extension II EIA

Extent of 50mm single frame image ——



Viewpoint 6: An Coileachan

Distance to nearest turbine: 8.074km

Camera: EOS 6D


Focal length: 50mm vertical (27°) x 28mm horizontal (65.5°)

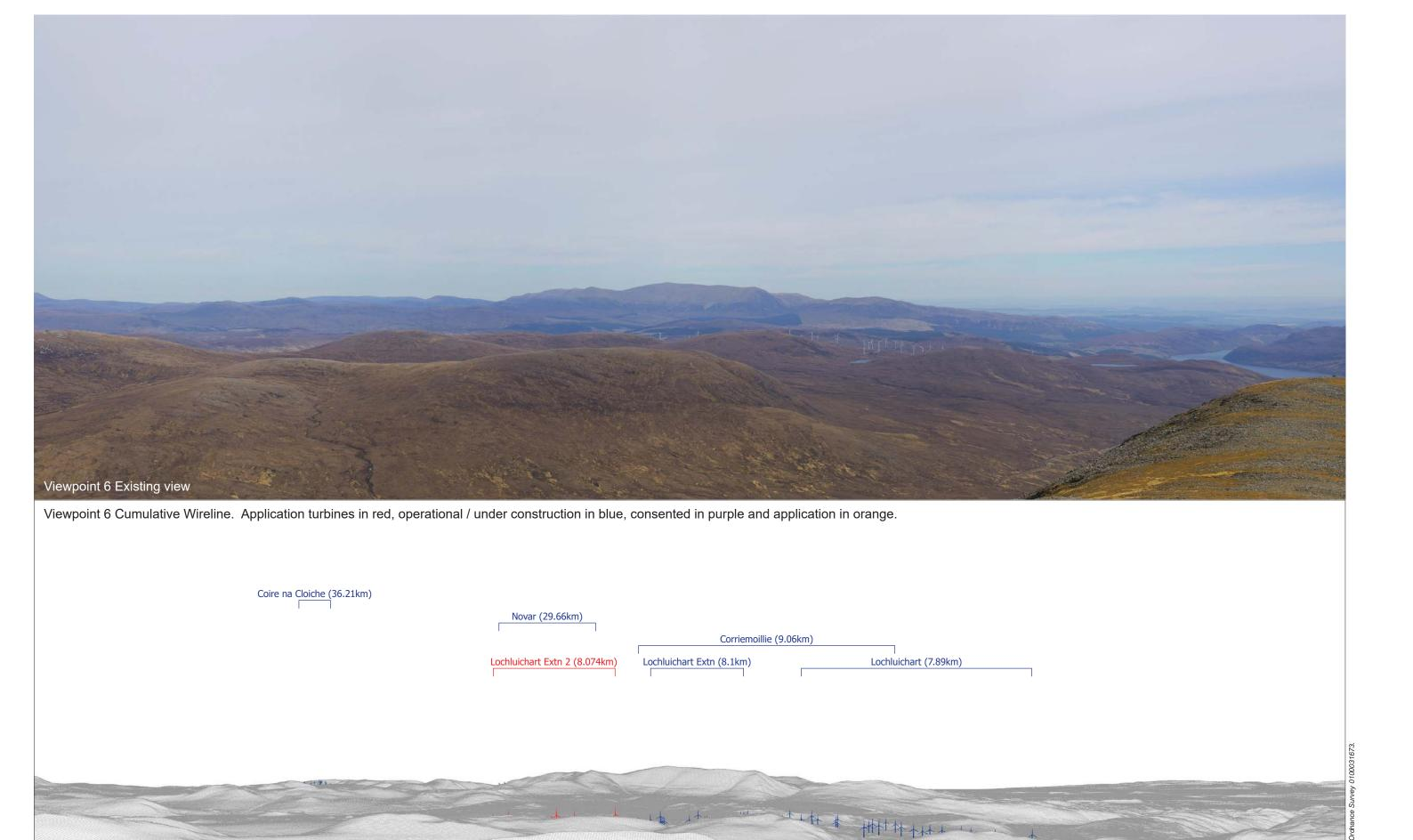
Camera height: 1.5m

Date: 03/05/17

Time: 14:14

The images contained on this page and the following two pages are not representative of scale and distance from the actual Viewpoint and show the wind farm development in its wider landscape context only.







 Viewpoint 6: An Coileachan
 Distance to nearest turbine: 8.074km
 Camera: EOS 6D
 Focal length: 50mm
 Camera height: 1.5m
 Date: 03/05/17
 Time: 14:14



Viewpoint 6: An Coileachan

Focal length: 75mm