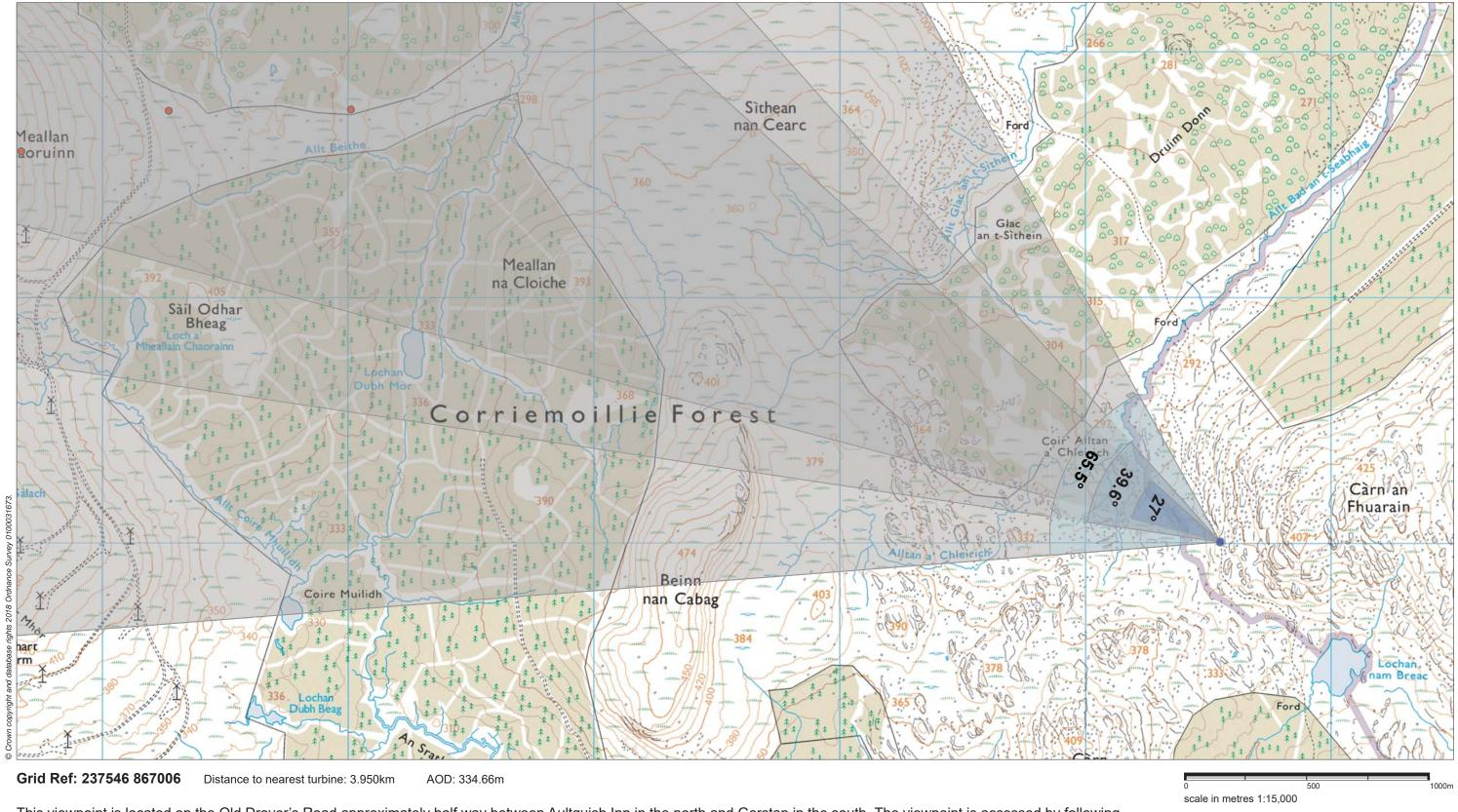
**Viewpoint 4: Old Drovers Route** 



This viewpoint is located on the Old Drover's Road approximately half way between Aultguish Inn in the north and Gorstan in the south. The viewpoint is accessed by following the path south-east from Aultguish Inn, through the woodland on Druim Donn to the open hill slope on the western side of Carn na Dubh Choille (479m AOD).

THC Viewpoint 4
Old Drovers Route
Fig 9.36

Lochluichart Wind Farm Extension II EIA

Extent of 50mm single frame image



**Viewpoint 4: Old Drovers Route** 

Distance to nearest turbine: 3.950km


Camera: EOS 6D

Focal length: 50mm vertical (27°) x 28mm horizontal (65.5°)

Camera height: 1.5m

Date: 04/05/17

Time: 12:23

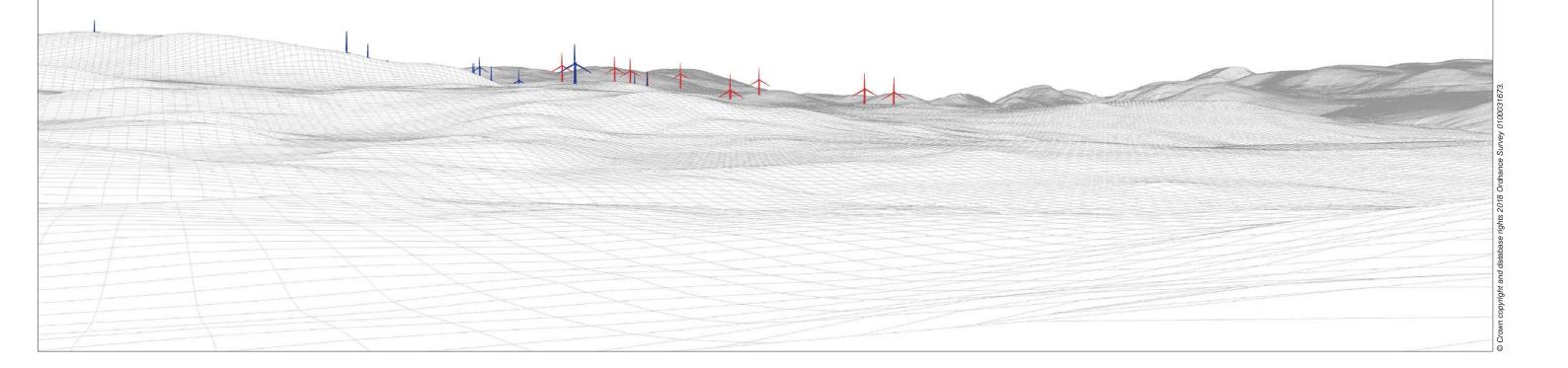




Lochluichart Extn (4.79km)

Lochluichart Extn 2 (3.950km)

Corriemoillie (2.34km)





**Viewpoint 4: Old Drovers Route** 



**Viewpoint 4: Old Drovers Route**