

Grid Ref: 237349 870830 Distance to nearest turbine: 3.646km AOD: 212.64m

This viewpoint is located at the start of the Strath Vaich access track where it joins the A835 to the immediate east of Black Bridge.

scale in metres 1:15,000

THC Viewpoint 2 A835, Black Water Bridge Fig 9.34

Lochluichart Wind Farm **Extension II EIA**

- Extent of 50mm single frame image –



Viewpoint 2: A835, Black Water Bridge

Distance to nearest turbine: 3.646km Camera: EOS 5D Mark II Focal length: 50mm

Focal length: 50mm vertical (27°) x 28mm horizontal (65.5°)

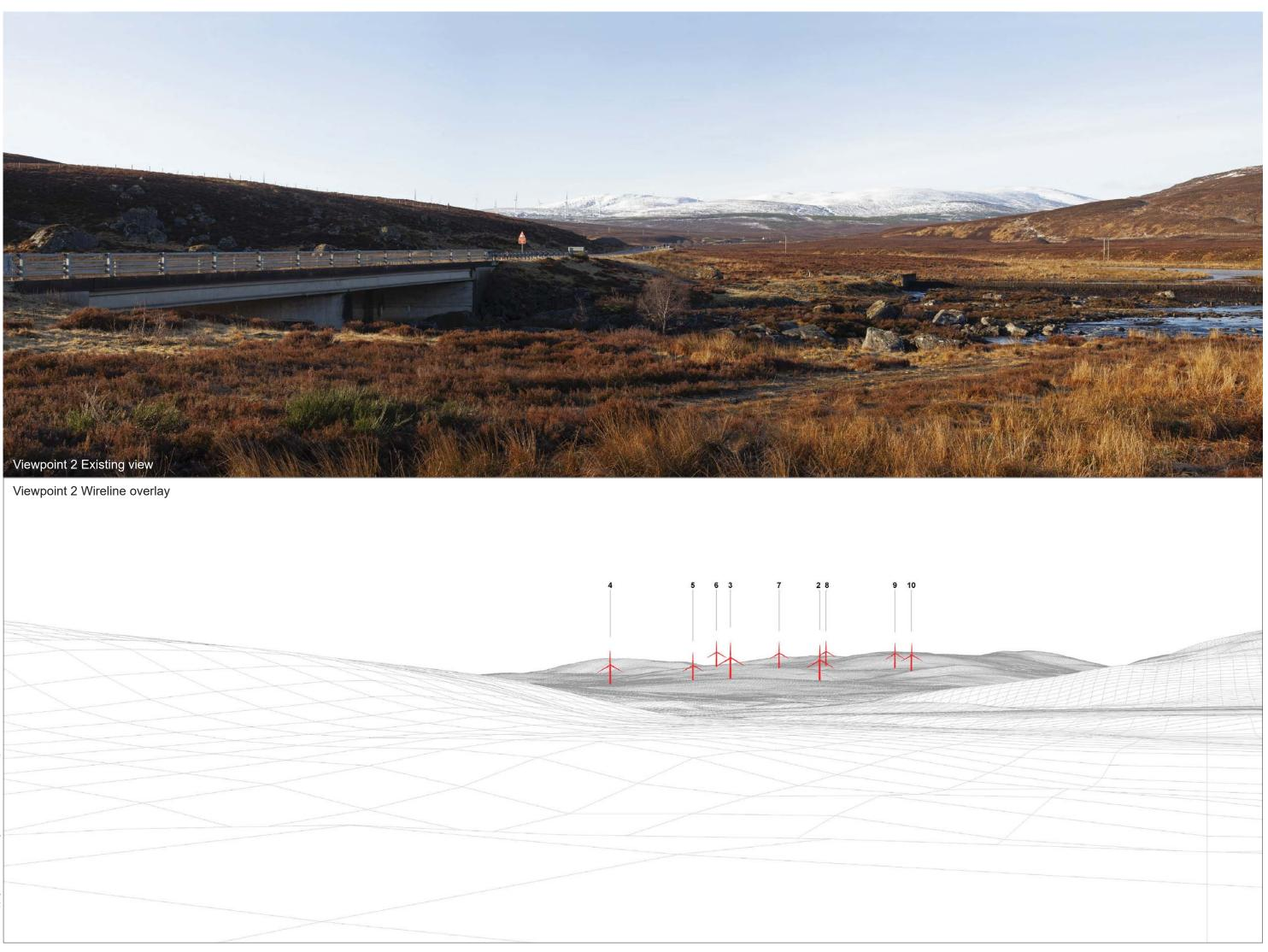
The images contained on this page and the following two pages are not representative of scale and distance from the actual Viewpoint and show the wind farm development in its wider landscape context only.

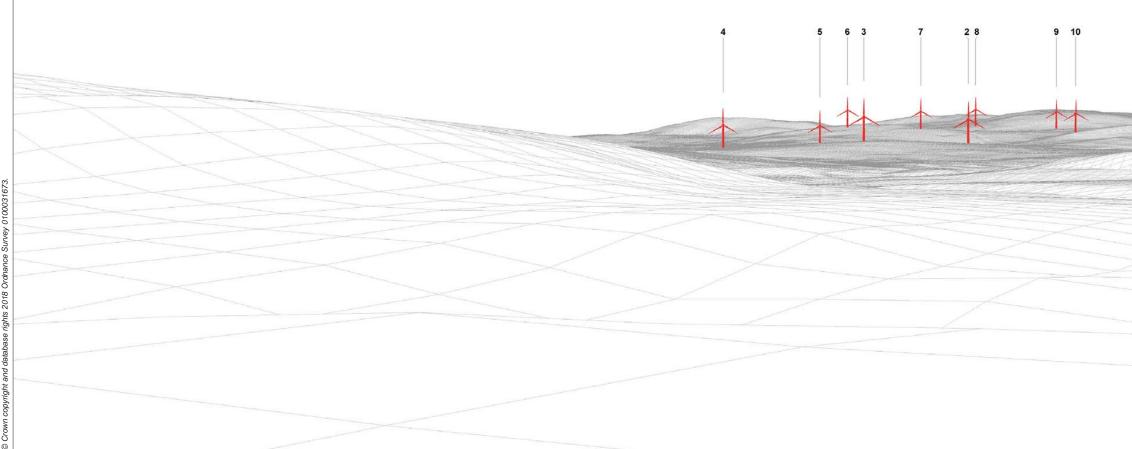
IMAGES FOR LANDSCAPE ASSESSMENT


Camera height: 1.5m

Date: 04/02/18

Time: 10:22









Viewpoint 2: A835, Black Water Bridge

When viewed at a comfortable arm's length, this image is representative of the maximum field of view of clear vision but is not representative of scale and distance.

IMAGES FOR VISUAL IMPACT ASSESSMENT

Camera height: 1.5m

Date: 04/02/18



Viewpoint 2: A835, Black Water Bridge This image should be viewed at a comfortable arm's length (approx. 500mm).

IMAGES FOR VISUAL IMPACT ASSESSMENT

Camera height: 1.5m

Date: 04/02/18

Time: 10:22