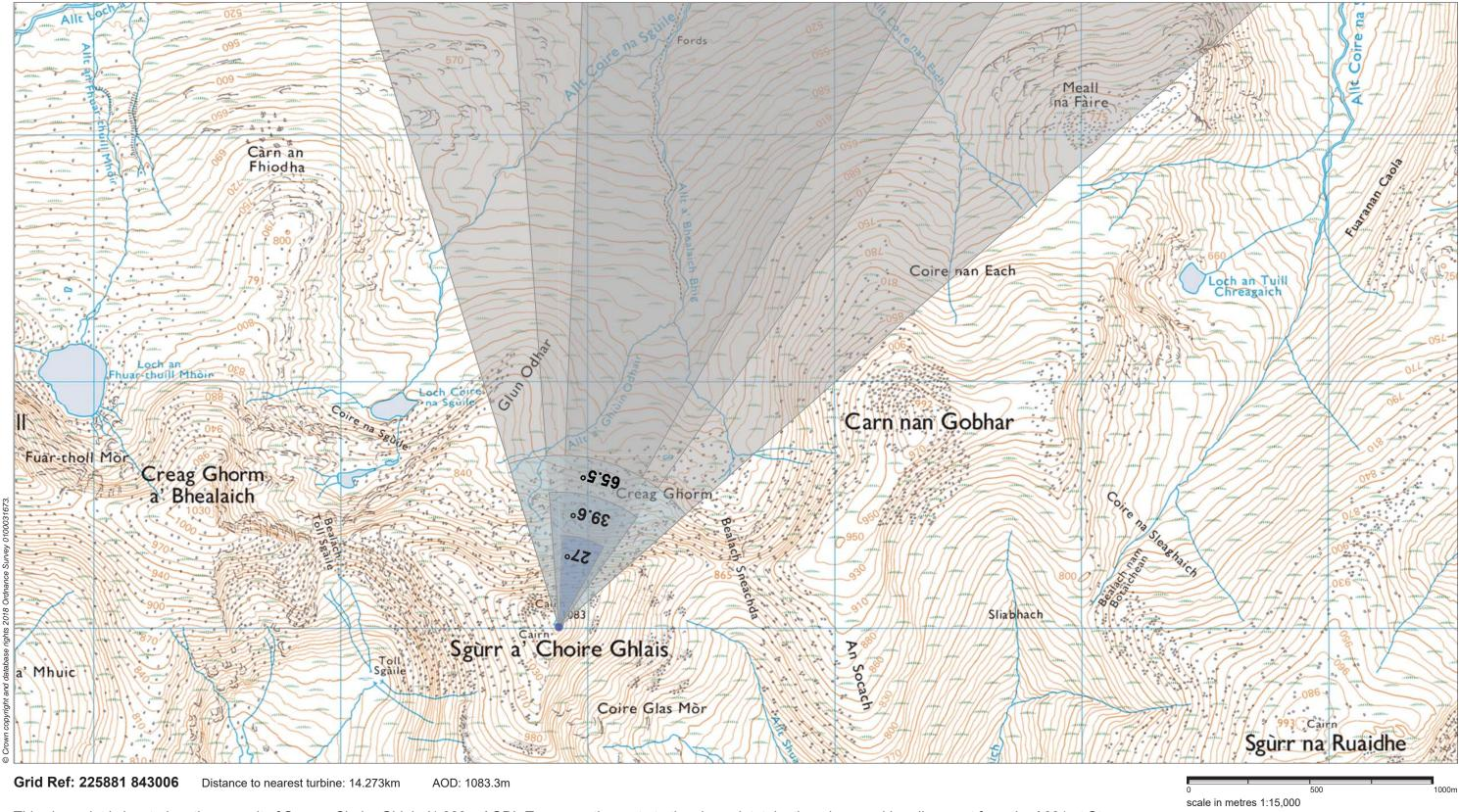
**Viewpoint 11: Sgurr a Choire Ghlais** 



This viewpoint is located on the summit of Sgurr a Choire Ghlais (1,083m AOD). To access the route to the viewpoint, take the minor road heading west from the A831 at Struy Bridge through Glen Strathfarrar. Follow this track for more than 13km along the north side of River Farrar and Loch Beannacharan, to the starting point where informal parking is situated to the north of the road on a grassy flat area. From this starting point, follow the track north alongside Allt Coire Mhuillidh, then branch north-west to navigate a route over Meall a Gheur-fheadain (775m AOD), before dipping down and ascending over the steep slopes to the summit of Sgurr a Choire Ghlais.

THC Viewpoint 11 **Sgurr a Choire Ghlais**Fig 9.43

Lochluichart Wind Farm Extension II EIA Extent of 50mm single frame image



Viewpoint 11: Sgurr a Choire Ghlais

Distance to nearest turbine: 26.474km

Camera: EOS 6D


Focal length: 50mm vertical (27°) x 28mm horizontal (65.5°)


Camera height: 1.5m

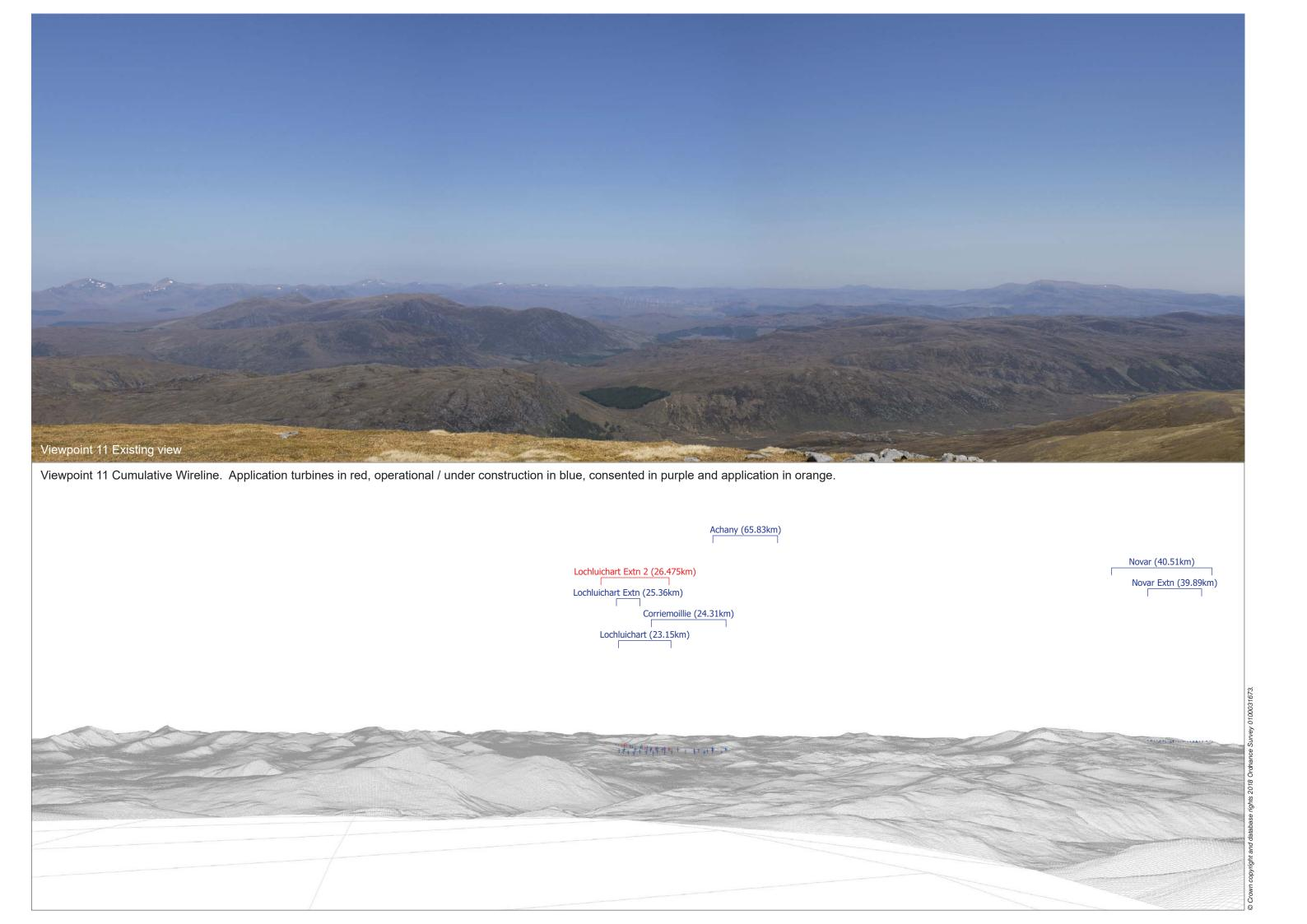
Date: 24/05/18

Time: 12:24

The images contained on this page and the following two pages are not representative of scale and distance from the actual Viewpoint and show the wind farm development in its wider landscape context only.









**Viewpoint 11: Sgurr a Choire Ghlais** 



Viewpoint 11: Sgurr a Choire Ghlais