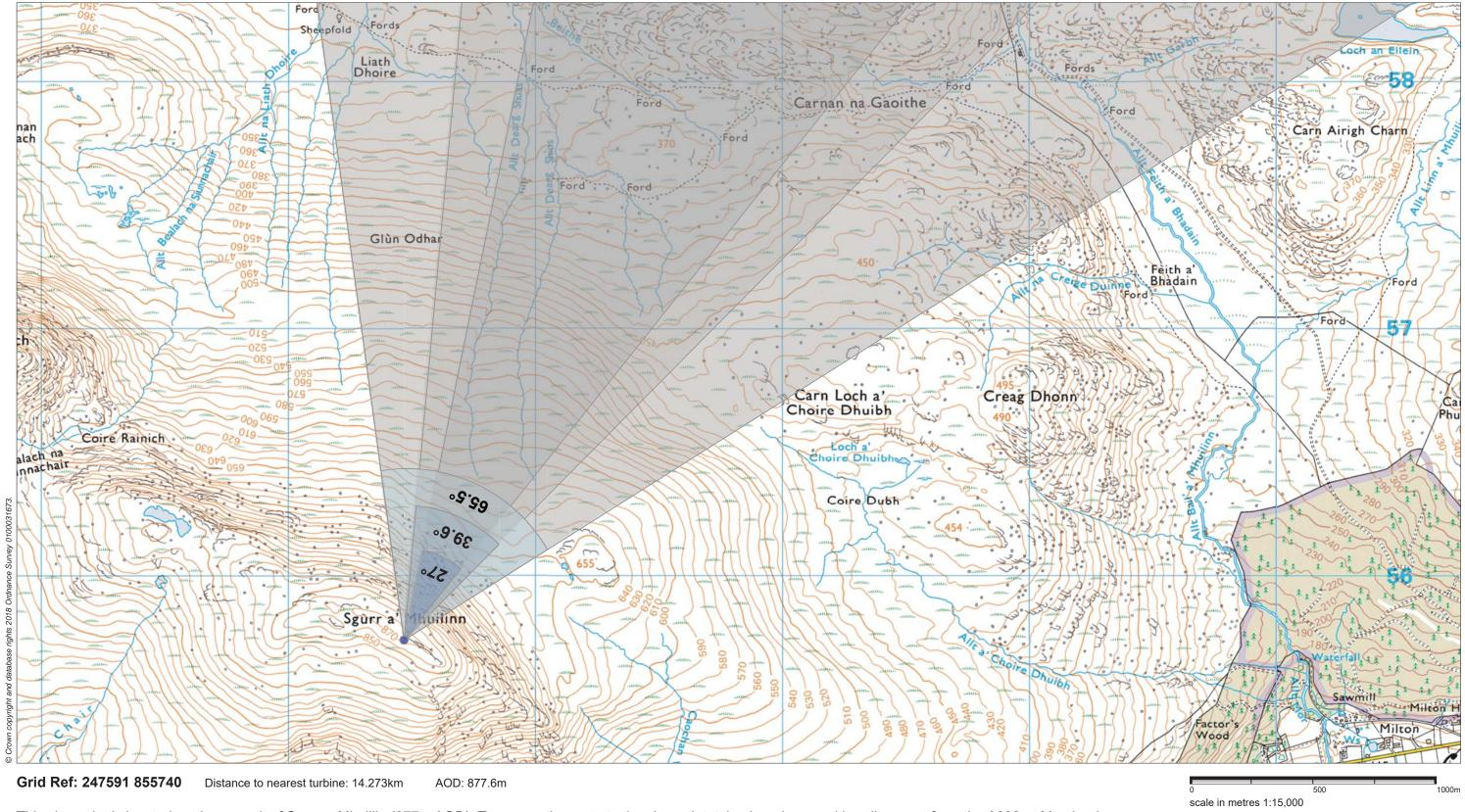
Viewpoint 10: Sgurr a Mhuillinn



This viewpoint is located on the summit of Sgurr a Mhuillin (877m AOD). To access the route to the viewpoint, take the minor road heading west from the A832 at Marybank through Strathconon. Follow this minor road for more than 20km through the small settlement of Milton, to the starting point at Strathanmore where informal parking is situated to the north of the road. From this starting point, walkers must navigate a route, north-west, across the steep hill slopes to reach the summit.

THC Viewpoint 10 **Sgurr a Mhuillinn** Fig 9.42

Lochluichart Wind Farm Extension II EIA

Extent of 50mm single frame image ——



Viewpoint 10: Sgurr a Mhuillinn

Distance to nearest turbine: 14.273km

Camera: EOS 5D Mark II

Focal length: 50mm vertical (27°) x 28mm horizontal (65.5°)

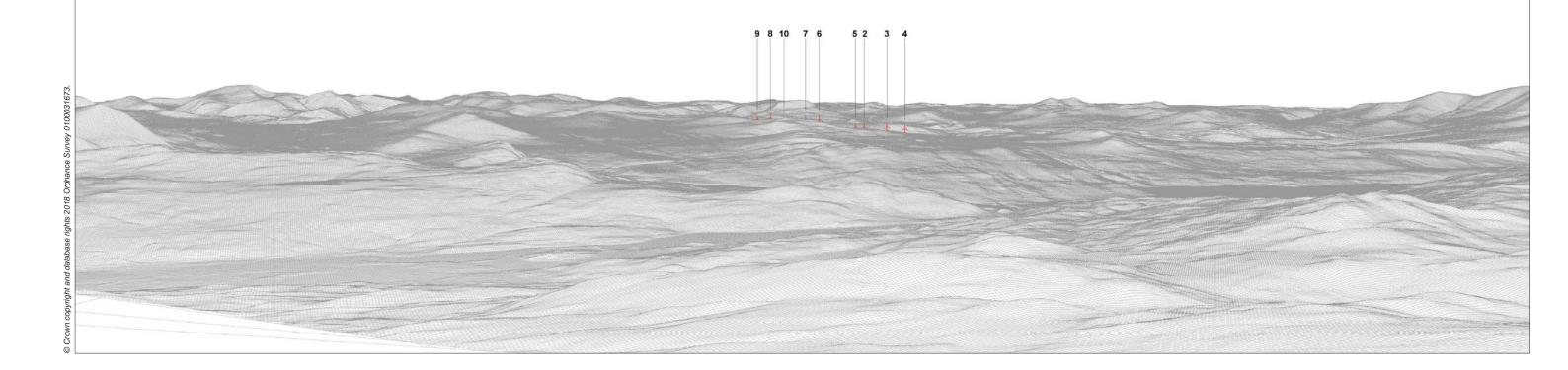
Camera height: 1.5m

Date: 05/06/18


5/06/18 Time: 11:04

The images contained on this page and the following two pages are not representative of scale and distance from the actual Viewpoint and show the wind farm development in its wider landscape context only.











Viewpoint 10: Sgurr a Mhuillinn



Viewpoint 10: Sgurr a Mhuillinn