




Viewpoint Location Plan Baseline Panorama 2.5





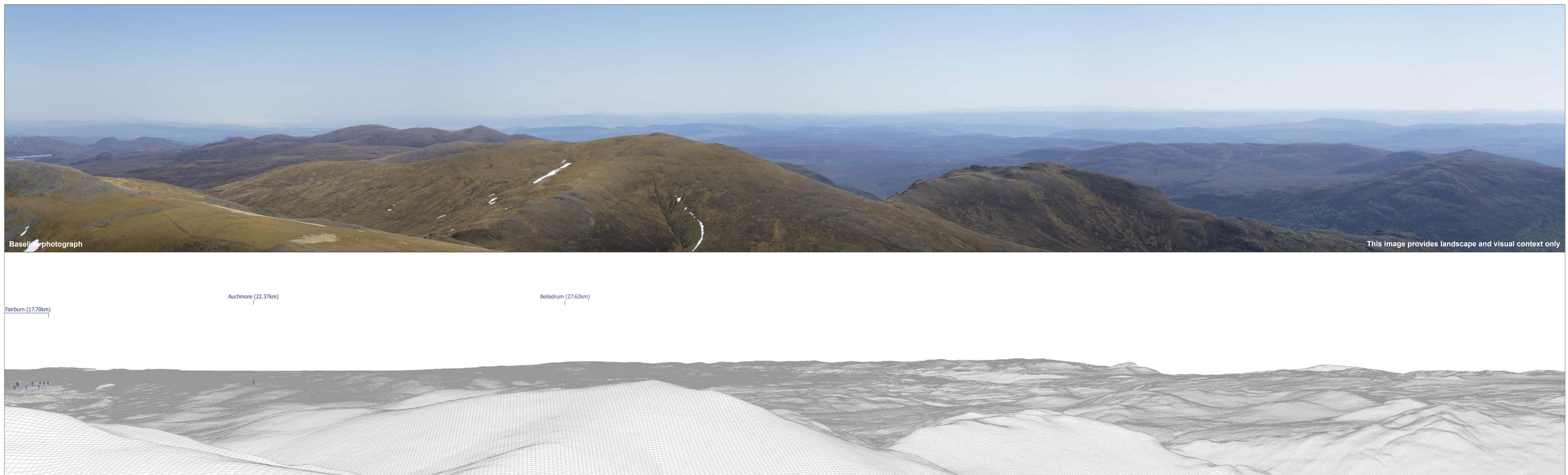
225881 E 843006 N 1083.3 m AOD 285° 26.474 km Horizontal field of view: Principal distance 90° (cylindrical projection) 522 mm Camera: Lens: Camera height: Date and time: Canon EOS 6D 50mm (Canon EF 50mm f/1.4) 1.5 m AGL 24/05/18, 12:24


Figure: 9.31b Viewpoint 11: Sgurr a Choire Ghlais



26.474 km

Date and time:






225881 E 843006 N 1083.3 m AOD 105° 26.474 km

Horizontal field of view: Principal distance

90° (cylindrical projection) 522 mm

Camera: Lens: Camera height: Date and time: Canon EOS 6D 50mm (Canon EF 50mm f/1.4) 1.5 m AGL 24/05/18, 12:24

Figure: 9.31d Viewpoint 11: Sgurr a Choire Ghlais



225881 E 843006 N 1083.3 m AOD 195° 26.474 km Horizontal field of view: Principal distance 90° (cylindrical projection) 522 mm Camera: Lens: Camera height: Date and time: Canon EOS 6D 50mm (Canon EF 50mm f/1.4) 1.5 m AGL 24/05/18, 12:24

Figure: 9.31e Viewpoint 11: Sgurr a Choire Ghlais

| S reference:                            | 225881 E 843006 N | Horizontal field of view: | 53.5° (planar projection) | Camera:           |
|---|-------------------|---------------------------|---------------------------|-------------------|
| Wireline drawir                         | ng                |                           |                           |                   |
|   |                   |                           |                           |                   |
|   |                   |                           |                           |                   |
|   |                   |                           |                           |                   |
|   |                   |                           |                           |                   |
|   |                   |                           |                           |                   |
|   |                   |                           |                           |                   |
|   |                   |                           | /                         |                   |
|   |                   |                           | /                         |                   |
| (71175) (712) (715) (7                  |                   |                           |                           |                   |
| 4.1.1.1.1.1.1.1.1.1.1.1.1.1.1.1.1.1.1.1 |                   |                           |                           | The second second |

Eye level: Direction of view: Nearest turbine:

1083.3 m AOD 15° 26.474 km

Principal distance812.5 mmPaper size:841 x 297 mm (half A1)Correct printed image size:820 x 260 mm

Lens: Camera height: Date and time:

Canon EOS 6D 50mm (Canon EF 50mm f/1.4) 1.5 m AGL 24/05/18, 12:24

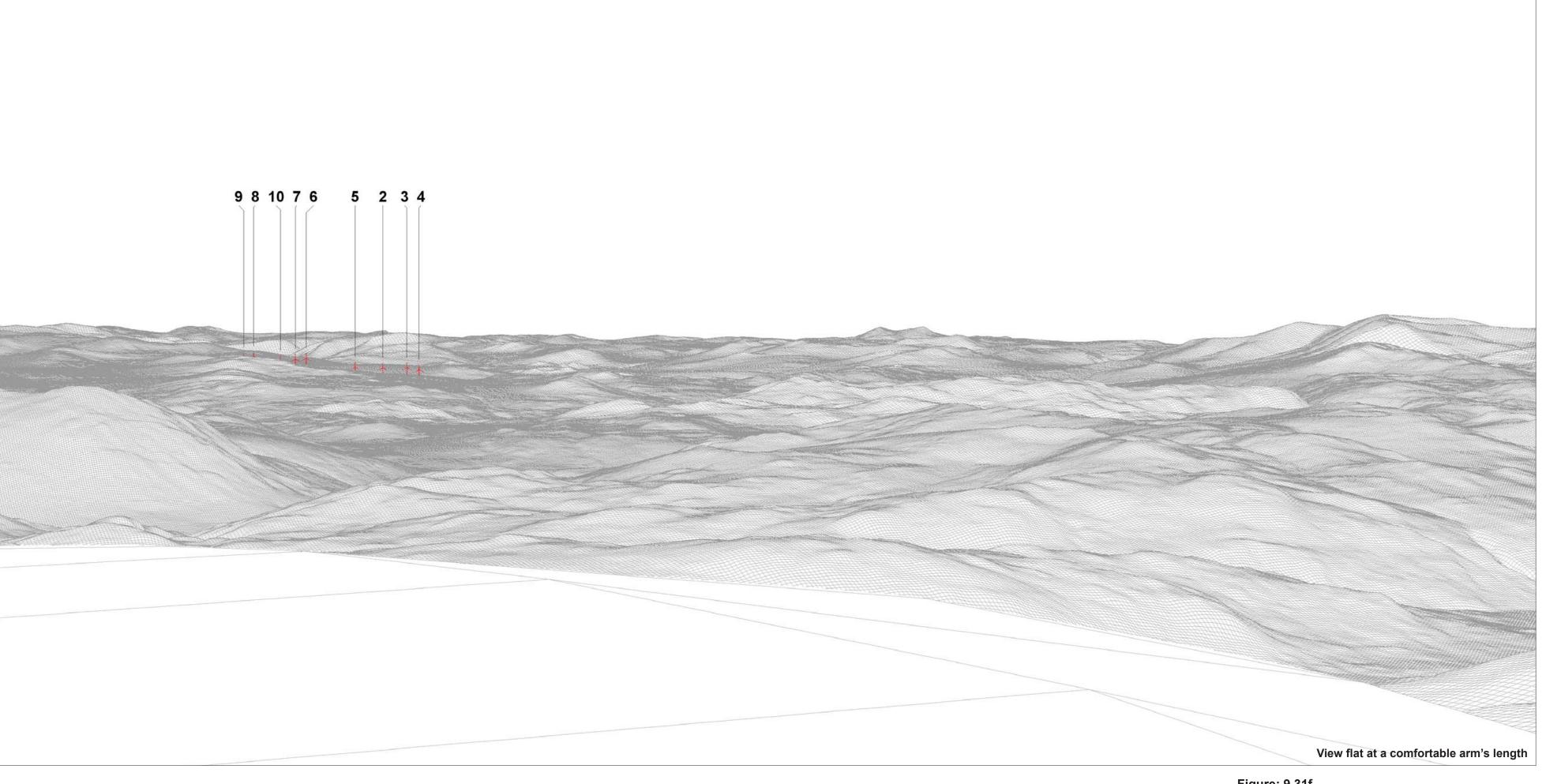


Figure: 9.31f Viewpoint 11: Sgurr a Choire Ghlais



225881 E 843006 N 1083.3 m AOD 15° 26.474 km

Horizontal field of view:53.5° (planar projection)Principal distance812.5 mmPaper size:841 x 297 mm (half A1)Correct printed image size:820 x 260 mm

Camera: Lens: Camera height: Date and time:

Canon EOS 6D 50mm (Canon EF 50mm f/1.4) 1.5 m AGL 24/05/18, 12:24

Figure: 9.31g Viewpoint 11: Sgurr a Choire Ghlais