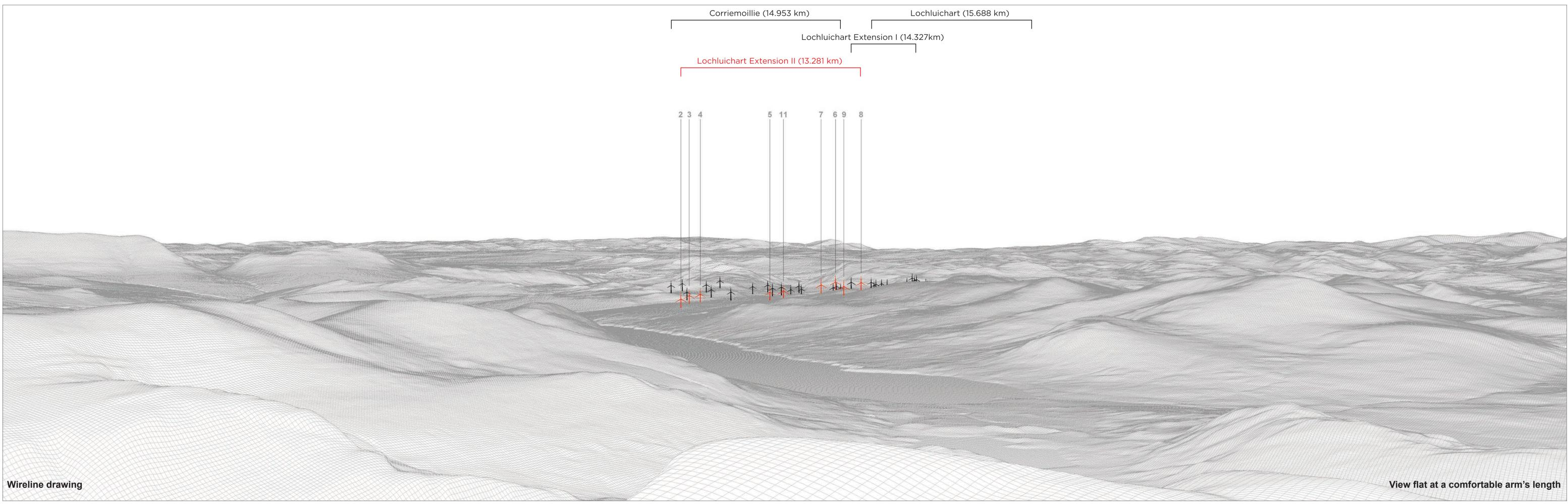
Lochluichart Extension II Wind Farm: Community Open Day Exhibition

Summit of Beinn Dearg



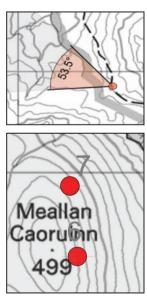
Wireline view illustrating Lochluichart Extension II wind farm layout.

Viewpoint Data: -

OS Reference: Eye level: Direction of view: Nearest turbine: Horizontal field of view Principal distance Paper size: Correct printed image sizes: Camera height: Turbine height (to tip):

- 225962 E 881147 N - c 1081.67 m AOD - 150 degrees - 13.281 km - 53.5 degrees - 812.5 mm - 841 x 594 mm (A1) - 820 x 260 mm - 1.5 m AGL - 133m

Legend: -

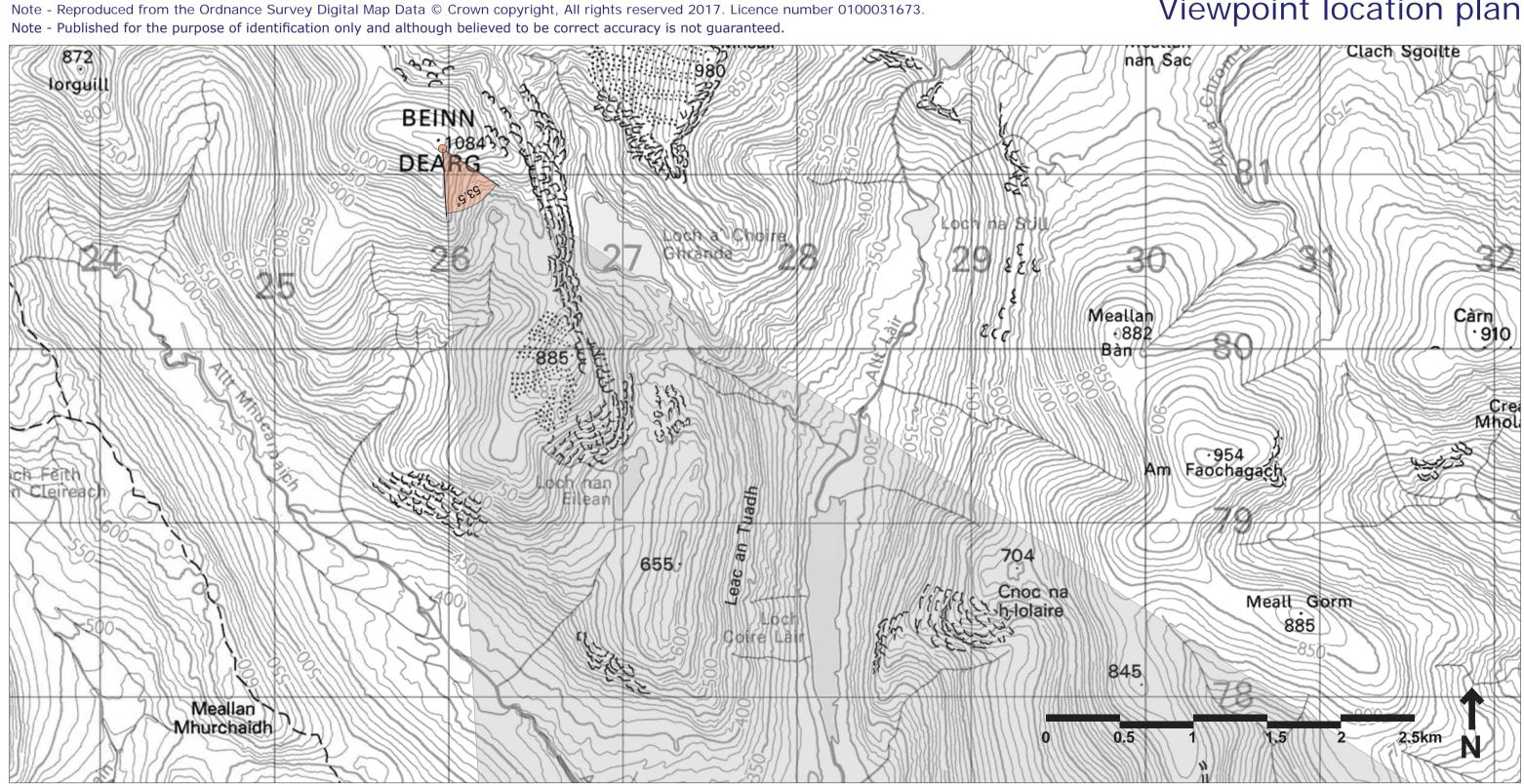


Wireline: While the landform and the curvature of the earth are taken into account, no features such as trees or buildings, which might otherwise obscure the views, are accounted for in the wirelines.

Note: Visualisations can give an impression of the appearance of a landscape and proposed wind farm. However neither photographs or visualisations can convey a view exactly as it would be seen by the human eye in reality.

Viewpoint location

Proposed layout



INFINERGY

Viewpoint location plan